SOIL, 9, 479–497, 2023 https://doi.org/10.5194/soil-9-479-2023 © Author(s) 2023. This work is distributed under the Creative Commons Attribution 4.0 License.





Research and management challenges following soil and landscape decontamination at the onset of the reopening of the Difficult-to-Return Zone, Fukushima (Japan)

Olivier Evrard 1 , Thomas Chalaux-Clergue 1 , Pierre-Alexis Chaboche 2,3 , Yoshifumi Wakiyama 3 , and Yves Thirv 4

¹Laboratoire des Sciences du Climat et de l'Environnement (LSCE/IPSL), Université Paris-Saclay, UMR 8212 (CEA-CNRS-UVSQ), Gif-sur-Yvette, France

²International Research Fellow of Japan Society for the Promotion of Science (Postdoctoral Fellowships for Research in Japan (Standard), Japan

³Institute of Environmental Radioactivity, Fukushima University, Kanayagawa, Japan
⁴French National Radioactive Waste Management Agency (Andra) –
Research and Development Division, Bure, France

Correspondence: Olivier Evrard (olivier.evrard@lsce.ipsl.fr)

Received: 14 April 2023 – Discussion started: 8 May 2023 Revised: 4 July 2023 – Accepted: 2 August 2023 – Published: 6 September 2023

Abstract. Twelve years after the nuclear accident that occurred at the Fukushima Dai-ichi Nuclear Power Plant (FDNPP) in March 2011, radiocesium contamination (with a large dominance of ¹³⁷Cs, with a 30-year half-life) remains a major concern in various municipalities of north-eastern Japan. The Japanese authorities completed an unprecedented soil decontamination programme in residential and cultivated areas affected by the main radioactive plume (8953 km²). They implemented a complex remediation programme scheme to remediate soils that are fundamental to life on Earth, relying on different decision rules depending on the waste type, its contamination level and its region of origin, after delineating different zones exposed to contrasted radiation rates. The central objective was not to expose local inhabitants to radioactive doses exceeding 1 mSv yr⁻¹ in addition to the natural levels. At the onset of the full reopening of the Difficult-to-Return Zone (DTRZ) in spring 2023, the current review provides an update of a previous synthesis published in 2019 (Evrard et al., 2019). Although this ambitious soil remediation and reconstruction programme has almost been completed in the 12 municipalities of Fukushima Prefecture in which an evacuation order was imposed in at least one neighbourhood in 2011, from the 147 443 inhabitants who lived there before the accident, only 29.9 % of them had returned by 2020. Waste generated by decontamination and tsunami cleaning/demolition work is planned to have been fully transported to (interim) storage facilities by the end of 2023. The cost of the operations conducted between 2011 and 2020 for the so-called "nuclear recovery" operations (including decontamination) was estimated by the Board of Audit of Japan in 2023 as JPY 6122.3 billion (~ EUR 44 billion). Decontamination of cropland was shown to have impacted soil fertility, and potassium fertilisation is recommended to limit the transfer of residual radiocesium to new crops. In forests that cover 71 % of the surface area of Fukushima Prefecture and that were not targeted by remediation, radiocesium is now found in the upper mineral layer of the soil in a quasi-equilibrium state. Nevertheless, ¹³⁷Cs concentrations in forest products (including wood for heating and construction, wild plants, wildlife game, mushrooms) often keep exceeding the threshold values authorised in Japan, which prohibits their exploitation in the area affected by the main plume. Radionuclides from forests were shown to be exported in dissolved and particle-bound forms to downstream river systems and floodplains, although multiple monitoring records showed the continuous decrease in radiocesium concentrations in both river water and sediment across the main plume between 2011 and 2021. Fish contamination is now generally found to be below the threshold limits although reputational damage remains a major concern for local fishing communities. The remobilisation

of radiocesium from sediment accumulated in reservoirs of the region is also of potential concern as it may lead to secondary contamination of fish or irrigation waters supplied to decontaminated fields. Overall, this synthesis demonstrates the need to continue monitoring post-accidental radiocesium transfer in these environments and to keep sharing data in order to refine our predictive understanding of radiocesium mobility and consolidate the tools available to model contaminant transfer in ecosystems. In forests in particular, novel countermeasures and wood uses remain to be developed and tested. Furthermore, the hydrologic connectivity between soils under different ecosystems greatly influences long-term radiocesium transport. The consequences of extreme phenomena (e.g. typhoons, forest fires) that may become more frequent in the future as a result of global change in these contaminated environments should be further anticipated.

1 Introduction

The Fukushima Dai-ichi Nuclear Power Plant (FDNPP) accident that occurred in March 2011 resulted in the emissions of large quantities of radionuclides into the environment (Morino et al., 2013). Among these radionuclides, more than 10 years after the accident, radiocesium is the most problematic substance (mainly for its longer-lived ¹³⁷Cs isotope ($T_{1/2} = 30$ years) as less than 10 % of the shorter-lived ¹³⁴Cs isotope ($T_{1/2} = 2$ years) emitted initially in similar quantities as ¹³⁷Cs was still found in the environment by 2022). The fraction of other isotopes such as those of plutonium that was supplied by the FDNPP accident and that were detected shortly after March 2011 in environmental samples (2011–2013) have no been longer detected in the last years (Diacre et al., 2023). As the main radioisotope being found in the vicinity of FDNPP 12 years after the accident, ¹³⁷Cs is a gamma emitter that is quickly bound to clay minerals (mainly micas such as illite and vermiculite), which show frayed-edge sites with high selectivity for Cs⁺ cations (Cremers et al., 1988; Okumura et al., 2018). Accordingly, ¹³⁷Cs may therefore persist in soils and contaminate them for several decades, which may prevent them from fulfilling their functions and providing the expected ecosystem services (Keesstra et al., 2016). Possible exposure of organisms to radiations emitted by radiocesium found in soils and other environmental compartments together with the food chain contamination justified the evacuation and/or the decontamination of those zones exposed to radiation dose rates exceeding a given threshold – i.e. typically 20 mSv yr⁻¹ in emergency conditions and 1 mSv yr⁻¹ in "normal" conditions as recommended by the International Commission on Radiological Protection (ICRP, 2020; Lyons et al., 2020). Although the impact of high radiation doses is debated for Fukushima, a recent study showed the natural rewilding of the Fukushima landscape following human abandonment, and suggested that if any effects of radiological exposure in mid- to large-sized mammals in the Fukushima Exclusion Zone existed, they occurred at individual or molecular scales, and did not appear to manifest (or have not yet manifested) in population-level responses (Lyons et al., 2020). Another potential issue associated with ¹³⁷Cs is related to the fact

that different types of microparticles bearing this radioisotope were found in the environment and that their inhalation may lead to specific health risks (Hagiwara et al., 2021; Okumura et al., 2019; Miura et al., 2018).

Contrary to the situation observed after the Chernobyl accident, where a large (i.e. 30 km radius zone) contaminated area remained evacuated and abandoned for several decades, resulting in a large-scale rewilding of the area (Fesenko et al., 2022), the Japanese authorities decided to conduct ambitious decontamination works in residential and cultivated areas affected by the main radioactive plume (Yasutaka and Naito, 2016). Different zones were delineated to organise decontamination works depending on the initial radioactive contamination levels found in these zones and the resulting exposition of inhabitants and workers to radiation dose rates. The long-term goal was to keep individual exposure doses below 1 mSv yr^{-1} or $0.23 \,\mu\text{Sv h}^{-1}$ (reference level of exposure dose in normal times as recommended by the ICRP). In immediate post-accidental conditions (so-called "emergency exposure situations"), higher dose exposure levels have been allowed (the 20 mSv yr⁻¹ level was set in Japan for residency, which corresponds to $3.8 \,\mu\text{Sy}\,\text{h}^{-1}$ as it takes into account the fact that people spent a maximum of 8 h d⁻¹ outdoors and 16 h d⁻¹ indoors, with indoor dose exposures being 40 % of those outdoors). A level of $5 \,\text{mSv} \, \text{yr}^{-1}$ or $2.5 \,\mu \text{Sv} \, \text{h}^{-1}$ has also been defined to enforce the individual dose control for workers (e.g. decontamination works, working in forests) in exposed areas of Japan.

As a result of the progressive radioactive decay and the associated decrease in air dose rates with time, evacuation orders have been gradually lifted in some areas, while they were maintained in the areas exposed to the highest radiation dose rates (i.e. Difficult-to-Return Zone, DTRZ, or 帰還困難区域 in Japanese; Fig. 1). The 20 mSv yr⁻¹ threshold remained the main guide to delineate these zones, as the so-called DTRZ corresponds to the area where the exposure dose was expected to exceed this value even 5 years after the accident (i.e. by 2016). To allow reopening the Special Decontamination Zone (SDZ) and DTRZ, decontamination was conducted across wide areas of Fukushima and neighbouring prefectures in Japan, starting with the less contaminated areas (i.e. Intensive Contamination Survey Areas,

ICAs, or 污染状況重点調查地域 in Japanese), followed by the SDZ (除染特別地域 in Japanese; Evrard et al., 2019) and, finally, parts of the DTRZ (Fig. 1).

Decontamination was completed between 2017 and 2019 in the ICAs and in the SDZ, with the progressive transfer of remediation waste to interim storage facilities built in Okuma and Futaba towns (Fig. 2). After a partial reopening in 2022, several additional portions of the DTRZ will be reopened from 2023 onwards without obligatory decontamination except in "Special Reconstruction and Revitalization Zones" (特定復興再生拠点区域; Fig. 2). Nevertheless, residential and cultivated zones of the DTRZ located outside of these Specific Reconstruction and Revitalization Zones may be decontaminated as well, in response to the local residents' willingness to see their property remediated.

According to the definition given by the Japanese Ministry of Environment, a Specific Reconstruction and Revitalization Zone is an area within the DTRZ where environmental rehabilitation projects, such as decontamination and house demolition, are being promoted together with infrastructure development in order to lift the evacuation order. These zones, made possible following Amendments made to the Fukushima Act on Special Measures for Reconstruction and Revitalization (Act No. 25 of 31 March 2012; Cabinet Order, 2012), are set up by the mayor of the municipality, and a plan is prepared and needs approval from the Prime Minister. The plan is being undertaken and will be completed within 5 years of approval, and its completion will allow the evacuation order to be lifted.

In this unique transition context, it is timely to provide an updated synthesis and feedback after an initial review article published in 2019 (Evrard et al., 2019) regarding the completion of this unique remediation programme. The goal is to make the latest information available to the international community and to identify the main challenges for ongoing and future research at the time when the Fukushima DTRZ will be reopened (i.e. spring 2023). Although the current article will mainly focus on the resumption of forestry and agricultural activities in the main plume, it will also address the impacts of decontamination on transfer of radionuclides in different terrestrial environments. Of note, the general transfer of radionuclides in Fukushima environments was also covered by recent comprehensive synthesis articles (Table 1), although not with a focus on the impact of decontamination. In contrast, the current article will not address the fate of radioactive contamination in coastal and marine waters, which can be found elsewhere (Table 1).

The privileged option is rather to identify the lessons of that unprecedented soil decontamination programme, as well as the gaps and needs in remediation actions. After summarising the calendar for reopening, data on people having returned and the costs of the remediation works, the challenges for restarting soil cultivation in the remediated cropland will be discussed. Then, focus will be laid on decontamination tests and methods in forests, as these areas, cov-

ering ca. 75% of the fallout-impact region, have not been remediated at this stage (with the exception of 20 m-wide buffer strips around houses and roads) and radionuclide cycling remains active in these zones. Furthermore, the potential export of radionuclides stored in soils under forests will also be addressed, as this may provide a long-lasting source of contamination to downstream – remediated – or non-decontaminated environments. The situation in ponds and reservoirs where ¹³⁷Cs may be remobilised from sediment will also be examined. Finally, the main challenges for ongoing and future research will be synthesised.

2 Reopening of the zones and return of previous inhabitants

Overall, 165 000 inhabitants were evacuated from the main fallout zone in 2011, and 28 000 people remained officially considered evacuees by November 2022 (Reconstruction Agency, 2023). The plans for rehabilitation of six towns (Futaba, Okuma, Namie, Tomioka) and villages (Iitate, Katsurao) in the DTRZ - submitted between September 2017 and May 2018 - were approved, and demolition/decontamination is underway or has been completed. Evacuation orders have been lifted in spring 2022 in part of Futaba Town (Futaba Station area), part of Okuma Town (Ono Station area), Tomioka Town (around Yonomori Station) and Katsurao Village. Evacuation orders were expected to be lifted in spring 2023 in similar zones in Namie Town, Tomioka Town and Iitate Village (Fig. 2). According to an extensive report of the Board of Audit of Japan (会計検査院) published in February 2023 (Board of Audit of Japan, 2023), from the 12 municipalities of Fukushima Prefecture in which an evacuation order was imposed in at least one neighbourhood in 2011, only 29.9 % of the 147 443 inhabitants who lived there before the accident had returned by 2020 (i.e. 44 028 inhabitants). Strong variations in the proportion of returnees were observed, ranging from less than 5% of the initial population in municipalities remaining largely closed in 2020 (i.e. Futaba, Okuma, Tomioka, Namie) up to 69.9 % in Tamura (where only a small part was located within the DTRZ).

3 Progress and cost of remediation works

Updated information related to decontamination is regularly provided in the Japanese language on a specific website of the Japanese Ministry of Environment (http://josen.env.go. jp/, last access: 31 August 2023), but much less information is regularly communicated in English. For the aggregated costs, information has been made available from the above-mentioned extensive report of the Board of Audit of Japan published in February 2023 (Board of Audit of Japan, 2023).

The management of radioactive waste (i.e. containing at least 8000 Bq kg⁻¹ of radionuclides) depends first on the na-

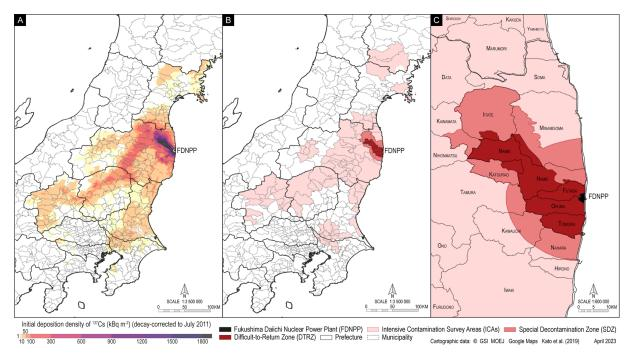


Figure 1. (a) Map of the ¹³⁷Cs deposition on soils across north-eastern Japan following FDNPP after Kato et al. (2019a); (**b–c**) delineation of the areas where decontamination works have been conducted following the FDNPP accident in Japan including Intensive Contamination Survey Areas (40 municipalities; 7836 km²), Special Decontamination Zone (parts of 11 municipalities; 1117 km²) and Difficult-to-Return Zone (parts of eight municipalities; 335 km²; source: Japanese Ministry of Environment). The corresponding shapefiles can be freely downloaded from Evrard et al. (2023).

ture of the material, i.e. whether it consists of soil/vegetation resulting from decontamination works (referred to as category 1) or whether it consists of debris related to the tsunami or to the demolition operations in residential settlements (referred to as category 2; Fig. 3).

For the second category of waste, a threshold of $100\,000\,\mathrm{Bq\,kg^{-1}}$ of $^{137}\mathrm{Cs}$ has been set to determine the disposal location of this material.

Waste from the area where countermeasures were implemented (so-called "specified waste") outside of the DTRZ and with a 137 Cs content lower than $100\,000\,\mathrm{Bq\,kg^{-1}}$ is being stored in a specific disposal site opened in Tomioka Town on 17 November 2017 (Fig. 2). For the waste originating from the DTRZ, it is being disposed at the Clean Centre ($^{\prime\prime}$) $^{\prime\prime}$ $^{\prime\prime}$ $^{\prime\prime}$ $^{\prime\prime}$) in Futaba Town as decided on 5 August 2022 (Fig. 2; Japanese Ministry of the Environment, 2023a) along with the domestic waste produced in the eight municipalities of Futaba County (including Hirono Town, Naraha Town, Tomioka Town, Kawauchi Town, Okuma Town, Futaba Town, Namie Town and Katsurao Village, covering a surface area of $866\,\mathrm{km}^2$).

Regarding the waste resulting from decontamination (soil and vegetation; category 1), as of 7 March 2023 (Japanese Ministry of the Environment, 2023a), the progress of these operations has exceeded 90%, with the latest work being

completed in the Special Reconstruction and Revitalization Zones of the DTRZ.

Out of a total of 1372 temporary storage sites scattered across the landscapes in Fukushima Prefecture, by February 2023, 31 sites were still storing soil to be removed, 1341 had seen their waste being completely removed, and 1070 temporary storage sites had been restored to their original state. Waste amounting to 13.43 million m³ was transported to interim storage facilities. The soil removed from these sites was sorted and processed, and as of late February 2023, approximately 11.54 million m³ of this waste was stored at the interim storage facilities. Furthermore, 17 382 steel rectangular containers filled with ash dust mainly resulting from biomass combustion were stored at the same facilities by February 2023. At the end of January 2023, approximately 1.42 million t of waste had been treated at each at the temporary incineration facilities operated by national authorities. Wood crushers are being used to limit the volume of waste from forests (with corresponding volume reduction rates between 45 % and 63 %), and combustible waste (i.e. fallen leaves and branches) is being incinerated at these temporary facilities with a very high volume reduction (96 %-99 %) and a very low transfer of 137 Cs to exhaust air (< 0.3 Bq m⁻³; Hashimoto et al., 2022a). Special attention is nevertheless being required for the subsequent management of combustion ash with high 137 Cs concentrations (> 2000000 Bq kg $^{-1}$).

Table 1. Selection of other review articles and reports dealing with specific radionuclide transfer processes or remediation techniques along with their social impacts in different environmental conditions.

Торіс	References
Continental transfer of fallout radionuclides	Evrard et al. (2015), Onda et al. (2020)
Environmental behaviour of fallout radionuclides	Nanba et al. (2022), IAEA-TECDOC-1927 (2020), Tagami et al. (2022), Nakajima et al. (2019)
Forest transfer of fallout radionuclides	Hashimoto et al. (2022c); Kimura (2023, 2021), Mabon (2019)
Impact of radionuclides on freshwater environments	Nagao (2021), Asanuma-Brice et al. (2023)
Impacts of radionuclides on agriculture	Nakanishi and Tanoi (2016), Kuroda et al. (2021), Vandenhove and Turcanu (2016)
Oceanic transfer of fallout radionuclides	Buesseler et al. (2017), Xixi et al. (2022), Mabon and Kawabe (2022)

In accordance with the Act on Special Measures Concerning the Handling of Contamination by Radioactive Substances, specified waste containing more than $100\,000\,\mathrm{Bq\,kg^{-1}}$ of $^{137}\mathrm{Cs}$ is also being stored at these interim storage facilities in Okuma and Futaba towns, which became operational in October 2017. These facilities covered a total area of 1285 ha acquired from 1853 land owners by late February in 2023 (orange surface areas in Fig. 2). According to the Japanese law, this material is supposed to be transported to final disposition sites located outside of Fukushima Prefecture at locations that remain to be selected by 2047 (i.e. 30 years after the interim storage facilities became operational).

The costs of the recovery and reconstruction operations conducted by the Japanese authorities following the Great East Japan Earthquake and the associated nuclear accident at FDNPP during the period between 2011 and 2020 were recently synthesised by the Board of Audit of Japan in February 2023 (Board of Audit of Japan, 2023). A conversion rate of EUR 1 = JPY 140 (as of 1 January 2023) was used in the current text. They estimated that the total of these costs reached JPY 38 171.1 billion (~ EUR 273 billion), with a provisioned and remaining budget of JPY 6144 billion (\sim EUR 44 billion). Among these costs, 20 % of the budget (JPY 7745.6 billion; ~EUR 55 billion) was devoted to reconstruction/public works and 16% of the budget (JPY 6122.3 billion; ~ EUR 44 billion) was spent on the "nuclear recovery policy" including decontamination. Most of the provisioned and unused budget by 2020 is expected to be spent on reconstruction/publics works (34 % of residual budget; JPY 2094 billion; ~ EUR 14 billion) and nuclear recovery (22 %; JPY 1343.9 billion; \sim EUR 9.6 billion). For the period between 2011 and 2020, as the annual budget of the State of Japan varied around ~ JPY 90 000-100 000 billion (\sim EUR 700–800 billion), this demonstrates that the budget spent on the reconstruction following the Great East Japan Earthquake and the associated nuclear accident at FDNPP was far from negligible.

4 Recultivation of cropland

In the least contaminated cropland fields (with typical ¹³⁷Cs activities < 5000 Bq kg⁻¹), tillage and topsoil/subsoil interchange provided a common countermeasure (Evrard et al., 2019). A study conducted at an experimental site of the ICA (Ibaraki Prefecture) between 2011 and 2017 confirmed that ¹³⁷Cs concentrations in both soils and crops (i.e. soybean) decreased exponentially with time elapsed since the accident as a result of tillage operations (Li et al., 2019). In contrast, in paddy fields and other cropland with ¹³⁷Cs levels exceeding 5000 Bq kg⁻¹ (covering a surface area of \sim 827 km² in Fukushima Prefecture; Nakanishi, 2018), a major countermeasure for soil decontamination has generally consisted in the removal of the 5 cm upper layer concentrating radiocesium. In the SDZ and DTRZ, the addition of crushed granite and/or saprolite extracted locally and its mixing with the residual initial soil profile compensated for soil removal (Evrard et al., 2019). In the official reports and guideline books, this practice is justified by the need to supply "fresh", "clean" or "new" soil "in order to ensure the conditions that enable resumption of agricultural production are restored"(Japanese Ministry of Environment, 2013). However, this decontamination process may have led to a decrease in fertility of these soils and enhanced erosion, with strong heterogeneities within the fields (Inoue et al., 2020). Technical developments are currently under progress to contribute to the rapid assessment of soil fertility in this context based on hyperspectral reflectance measurements (400–2500 nm) of soil samples, and the subsequent calculation of spectral index algorithms (Inoue et al., 2020).

Another commonly applied countermeasure is the application of potassium (K) fertilisers in order to promote K–Cs (as

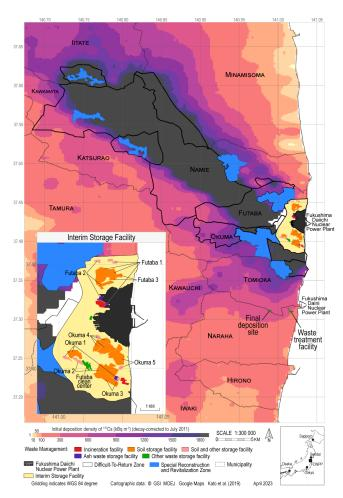


Figure 2. Detailed map of the reconstructed initial ¹³⁷Cs fallout decay-corrected to July 2011 (Kato et al., 2019a), the municipalities of the Difficult-to-Return Zone, the Specific Reconstruction and Revitalization Zones and the radioactive waste management and storage facilities (see the inset map for a close-up view on the location of these facilities). The corresponding shapefiles can be freely downloaded from Evrard et al. (2023).

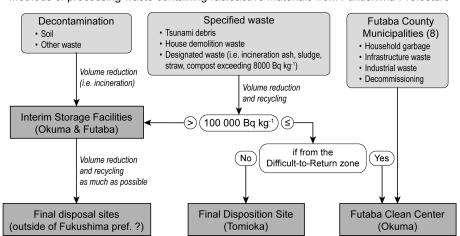
an analogue) competition at the soil solution-root interface and reduce the root uptake of radiocesium by crops (Zhu and Smolders, 2000). The positive effect of potassium fertiliser on radiocesium transfer to vegetation has been widely studied in post-Chernobyl studies; this countermeasure is most effective in soils with naturally low levels of exchangeable potassium. As a remedial action in contaminated soils of Fukushima Prefecture, increasing exchangeable potassium up to $25 \text{ mg K}_2\text{O} 100 \text{ g}^{-1}$ in soil was recommended for agricultural soils where the concentration of exchangeable potassium was below that level (Japanese Ministry of Agriculture, 2013). Furthermore, recent research based on field experiments demonstrated that a complementary soil property (i.e. non-exchangeable K) and a level of $< 50 \,\mathrm{mg}\,\mathrm{K}_2\mathrm{O}\,100\,\mathrm{g}^{-1}$ could be used as another threshold for use along with that of exchangeable K ($< 25 \text{ mg K}_2\text{O} 100 \text{ g}^{-1}$) to identify soils that would need additional K fertilisation (Kurokawa et al., 2020). Another field of research is devoted to the optimisation of agricultural practices for the K budget. For example, Nishikiori et al. (2020) investigated the plant-available K budget at the field scale by comparing two fields with different soil textures and drainage conditions. The major inputs of K to the fields were shown to be fertilisation, straw return and irrigation, while the major outputs were plant harvesting, surface runoff and water percolation. Nevertheless, most K harvested with the plants (85%) was brought back to the soil by straw return. In contrast, water percolation and surface runoff were the dominant output pathways, with most of K being discharged from the fields before mid-summer drainage, contributing significantly to the general negative K balance (comprising -20 to $-289 \,\mathrm{kg} \,\mathrm{ha}^{-1}$). Careful irrigation adapted to the soil conditions is thus recommended to reach a more appropriate K budget in soils in order to limit the radiocesium transfer to plants.

The potential transfer of radiocesium via irrigation water in paddy fields also remains a matter of concern. The monitoring of total and dissolved radiocesium in irrigation water, rice and soil from two decontaminated paddy fields showed that 85 % of radiocesium in irrigation water was not exported and remained in the field (Shin et al., 2019). However, the quantity of additional radiocesium supplied by irrigation water was negligible (~ 0.08 % of the initial inventory) compared to the initial supply by radioactive fallout in 2011. This resulted in very low soil to brown rice transfer factors of radiocesium (0.0015–0.0068).

In parallel to these studies investigating the transfer of radionuclides in cultivated land, strict controls were implemented by Japanese authorities to monitor radiocesium concentrations in food products. Accordingly, between 2012 and 2021, more than 2.5 million samples of food products were analysed for radiocesium (Nakamura et al., 2022). The Japanese radiocesium permitted levels (i.e. 100 Bq kg⁻¹ for general foodstuff and 10 Bq kg⁻¹ for drinking water) were not exceeded in more than 99 % of samples. Despite these low levels of contamination detected in foodstuff, Japanese food shipping restrictions remained imposed by many countries (including the European Union following Regulation 2016/6, China and South Korea) as of 2023, despite the US Food and Drug Administration (FDA) deactivating its import alert in September 2021 (US FDA, 2023).

5 Radionuclide cycling in forests and contamination of forest products

The situation in forests should receive particular attention, as they cover 71% of the surface of Fukushima Prefecture (ca. 970 000 ha; Hashimoto et al., 2022c). Evergreen coniferous trees (Japanese cedar – *Cryptomeria japonica*, Japanese cypress – *Chamaecyparis obtusa*, red pine – *Pinus densiflora*) used for construction timber account for about 40%



Methods of processing waste containing radioactive materials from Fukushima Prefecture

Figure 3. Procedures for the treatment of waste containing radioactive materials from Fukushima Prefecture, after information shared by Reprun Fukushima (Japanese Ministry of the Environment, 2023b).

and deciduous trees (konara oak – *Quercus serrata*) – mainly for paper-making materials and mushroom cultivation – for about 60% (Hashimoto et al., 2022d). Before the FDNPP accident, the Abukuma Highlands were actively used for cultivating trees (mainly konara oak) for producing mushroom logs.

The FDNPP accident atmospheric fallout was at the origin of the contamination of 2600 km² of forests, with radiocesium levels exceeding 100 kBq m⁻², which should be compared to the 360 km² surface area of cropland affected by those levels (Onda et al., 2020). Overall, 60 %-90 % of radiocesium that fell on cedar and cypress forests was first intercepted by the canopy (leaves and branches) and partially absorbed by the foliage. In contrast, the leaves of deciduous trees had not burst yet, and the level of fallout trapping was therefore lower in broadleaf forests (Hashimoto et al., 2022b; Kato et al., 2019b). Then, radiocesium was rapidly transferred by water (throughfall and stemflow) and defoliation (litterfall) towards the forest floor and the underlying mineral soil, which represented the most important pools of radiocesium a few years after the accident. Vertical redistribution of radiocesium between the forest floor and mineral layers was established within 1-2 years of fallout and changed slowly thereafter. The rapid accumulation in topsoil layers is likely related to the relatively wet climate, which promoted the early vertical migration of radiocesium in numerous Japanese forests. In the mineral soil layer, radiocesium is firmly retained on mineral soil particles and its content peaks at shallow depths (typically < 5 cm; Hashimoto et al., 2022b). However, despite the current low migration with depth, bioturbation by organisms may also contribute to further soil and associated radiocesium transfer across the soil profile.

In contaminated forests, both the forest floor and the topsoil layers now represent significant reservoirs of radiocesium available for root uptake by trees and understorey species. That phenomenon is the predominant cause of the long-term radiocesium recycling associated with the biomass turnover and that of a possible long-lasting contamination of forest products (Goor and Thiry, 2004). Variability in stemwood contamination (i.e. the trunk excluding the bark) is expected to depend on various factors: time after fallout, tree species and age, position in the stand, radiocesium and K contents in the soil, etc. (Ohashi et al., 2020). Initial vertical and radial movement of radiocesium within the stemwood and its redistribution between sapwood and heartwood have been variable, depending mainly on tree species (Ota and Koarashi, 2022). Radiocesium content and distribution in stemwood of both coniferous and deciduous trees is now approaching the equilibrium state, although higher ¹³⁷Cs concentrations in heartwood of cedars compared to oaks remain under investigation (Hashimoto et al., 2022b). An aggregated transfer factor for different major tree species has been proposed to calculate the tree organs contamination in radiocesium taking into account the total surface contamination levels estimated by airborne surveys (Hashimoto et al., 2020c). However, the proportion of radiocesium remaining in the forest floor of different forests remains quite variable (Imamura et al., 2020), which may induce uncertainty in further recycling by trees as radiocesium found in the organic layer (devoid of clay minerals) is usually much more bioavailable for root uptake (Thiry et al., 2000). Field monitoring of radiocesium bioavailability in soils was conducted at two neighboured forest sites (one with Japanese cedar, the other with konara oak) in Kawauchi Village between 2011 and 2017 (Manaka et al., 2019). An exponential decrease in the proportion of exchangeable ¹³⁷Cs was observed in organic and mineral soil layer samples at both sites. The proportion significantly decreased within 2-4 years of the accident, becoming almost constant thereafter (2 %-4 %). These results support the interpretation that contaminated forests have entered a steady-state phase of ¹³⁷Cs cycling. Several articles on tree contamination with time have been published in recent years and they all confirm similar findings, which increases our confidence in these results (Gonze et al., 2021; Yoschenko et al., 2022).

The fate of radiocesium cycling in forests can also be anticipated with numerical modelling. Recent simulations have shown that initial foliar absorption by coniferous trees and subsequent internal transfer promote radiocesium persistence in trees and thus have a strong possible impact on the early phasing of tree contamination (Thiry et al., 2018, 2020). The simulated contributions of foliage and root uptake to tree contamination were equivalent 10-15 years after the atmospheric deposits, but the further root uptake was too low to compensate for the activity decline in the tree with time. In a model inter-comparison for Japanese forests (Hashimoto et al., 2020a), convergent simulations confirmed that an equilibrium state in tree wood contamination is reached ca. 10 years after the initial fallout, even in konara oaks, and that they then decline slowly. The highest uncertainty in the simulations of wood contamination remains for newly planted trees, where root uptake is the only pathway. These results indicated that the parameterisation of long-term net root uptake remains uncertain without additional field monitoring.

Although there is no restriction on the use of wood as a building material, wood contamination in particular represents a problem for log production for mushroom cultivation and fuel chip production, not only in Fukushima but also in neighbouring prefectures (due to the lower ¹³⁷Cs limits – 40 or 50 Bq kg⁻¹ maximum – allowed for these uses of wood; see Table 2). Debarking of trunks can lower ¹³⁷Cs concentrations to allow wood to be used for biofuel production, although care will have to be taken to manage the resulting ashes (Hashimoto et al., 2022a). Technology for methane fermentation of contaminated wood biomass has also been tested (Hashimoto et al., 2022b), with the methane gas produced devoid of radiocesium, which was recovered instead in the fermentation digestate. However, decontaminating digestate before use as a common fertiliser remains problematic (Kobayashi et al., 2020). New challenges may involve the management of abandoned contaminated fields and certain waste substrates using new forests or short rotation coppice dedicated to bio-fuel production. This implies the in situ radiological control of radiocesium cycling on long timescales through appropriate and sustainable methods of biomass cultivation adapted to the Japanese ecological conditions and its conversion into energy as it was tested in post-Chernobyl studies (Vandenhove et al., 2001; Thiry et al., 2001) and, more recently, in post-Fukushima experiments (Kobayashi et al., 2013). Tree log soaking and/or further wood chip/sawdust washing in presence of a suitable radiocesium absorbent (e.g. Neda, 2013), represent other potential countermeasures, which still need to be tested or improved for the Fukushima conditions. For forests contaminated around Chernobyl, the

Table 2. Current radiocesium threshold values for forest products in Japan, after Hashimoto et al. (2022b).

Forest product	$\begin{array}{c} \text{Maximum radiocesium} \\ \text{concentration} \ (Bqkg^{-1}) \end{array}$
Tree logs for shiitake cultivation	50
Sawdust medium for mushroom cultivation	200
Firewood (for cooking)	40
Charcoal (for cooking)	280
Wood pellets	40
Bark compost for livestock bedding	400

study of Shaw et al. (2001) revealed that a cost-effective management strategy would also require novel alternative uses of forest products, which could provide added value to the standing crop in return for a small increase in public and worker doses. In that context, Dubourg (1996) recommended a radiological clean-up approach involving both the incineration of the most contaminated parts of the tree and the branches, and the transformation into paper pulp of the less contaminated part of the trunk. Another idea that emerged after the Chernobyl accident but that was never tested (Yves Thiry, personal communication, 2023) and that remains debated would imply a shift in the local use of wood products through e.g. the production of wood shingles after a special treatment of standing coniferous trees through debarking. As practised in Scandinavia from the early medieval period, debarking provokes the decline of the tree together with the resination of the stemwood. After several years of tree decline, the natural impregnation of the timber is supposed to be associated with a loss of potassium in stemwood and by analogy with a removal of radiocesium. Shingling (itabuki, 板葺) using cedar wood was widely used in forest areas of Japan and even in urban areas until the end of the Edo period (1603–1867; Japanese Architecture and Art Net Users Systems, 2001). Hopefully, by promoting a natural decontamination of wood, such a practice, once adapted, could also provide a source of added value and revitalisation for the local wood industry in contaminated forest areas.

Mushroom and wild plant contamination is still particularly problematic in a country where the hunt for mushrooms and wild/mountain vegetables is so popular both as a popular leisure activity or part of cultural traditions (offerings for Obon (お盆) Festival in August or New Year's Day). Satoyama (里山) traditions are widespread in mountainous rural zones located in the vicinity of forests in Japan where people live in harmony with nature and collect edible food from forests (including plants – referred to as sansai or 山菜 – and mushrooms). Because of the high contamination found in forests and its static character, the absence of decontamination and the ability of these organisms to absorb radiocesium efficiently, they represent the vast majority of food products exceeding the standard limit of 100 Bq kg⁻¹ (Hori et al., 2018), with the dominance of wild plants in spring

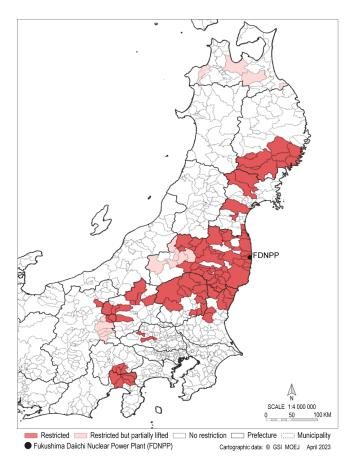


Figure 4. Map of the Japanese municipalities with mushroom shipping restrictions as of November 2022 after Hashimoto et al. (2022a). The corresponding shapefiles can be freely downloaded from Evrard et al. (2023).

and that of mushrooms in autumn (Hashimoto et al., 2022a). As of November 2020, shipping restrictions on mushrooms had been imposed by 117 municipalities in 11 prefectures (Fig. 4).

It is impossible to provide a comprehensive list of species to avoid collecting, as there are 4000–5000 species of wild mushrooms in Japan. Nevertheless, a study showed that although 76 % of the mushrooms collected between 2016 and 2019 in Kawauchi Village, located near the DTRZ, exceeded the maximum allowed threshold of 100 Bq kg $^{-1}$ in 137 Cs, the committed effective dose due to consuming mushrooms was lower than 1 mSv yr $^{-1}$ (Cui et al., 2020).

¹³⁷Cs concentrations in mushrooms were found to be related to the soil contamination, and normalised concentrations allow comparisons between regions/species. In general, as observed in forests contaminated around Chernobyl, mycorrhizal fungi living in symbiosis with trees have higher ¹³⁷Cs concentrations than saprotrophic fungi, obtaining their nutrients from decomposing dead wood and leaves (Komatsu et al., 2019). However, this general result was counterbalanced by the fact that some species showed different be-

haviour, which justifies the general prohibition of all mushrooms in a wide area across north-eastern Japan as a matter of precaution. In a similar way as for wild mushrooms, ¹³⁷Cs concentrations were found to be strongly variable in wild plants, with some plants showing noticeably higher contamination levels, e.g. koshiabura (*Eleutherococcus sciadophylloides*), and some cooking techniques were found to be effective to decrease ¹³⁷Cs levels in wild plants, e.g. Hashimoto et al. (2022a). There has also been a large impact in recreational activities, with a large decrease in the number of climbers and fishers visiting Fukushima Prefecture, along with a similar decrease in the number of urban visitors.

In addition to wild mushroom picking, mushroom cultivation is very popular in Japan and it represented 80 % of nonwood forestry production in 2017 (i.e. non-wood forestry production excluding timber, which accounted for 43 % of total forestry production in Japan). Two techniques are used, i.e. bed-log cultivation (mainly used for shiitake production) and sawdust medium cultivation, with the second technique having become increasingly dominant in recent decades in Japan (as it is less labour consuming and given the increasing preference of the Japanese population for mushrooms other than shiitake). Of note, wood-log standards are more stringent than those associated with sawdust, and the concentration of sawdust can then be adjusted to meet the standards. The increase in sawdust cultivation was further accentuated after the FDNPP accident, with the restriction of the production and shipment of shiitake mushrooms across a wide area in Japan. The problem is that wood (mainly of konara oak – Quercus serrata) from Fukushima Prefecture (e.g. Abukuma Mountains) was not only used for the local production of shiitake but also to provide mushroom logs used for the production carried out in other Japanese prefectures. This production had to be stopped because of the very high levels of ¹³⁷Cs (up to more than 10 times the index value) recorded in the production region (Hashimoto et al., 2022a). Interestingly, as observed for cultivated soils, a strong negative correlation was observed between radiocesium concentrations in the most recent branches of konara oak and exchangeable K in the soil surface (0-5 cm depth) layer (Kanasashi et al., 2020). Since mushroom log production requires a 20year cycle, long-term monitoring may open the way to better use of konara oaks grown on soils with high concentrations of exchangeable K to produce less-contaminated or even uncontaminated wood.

6 Decontamination of forests

Forest decontamination methods can be subdivided into two groups: (i) the measures actually implemented in Fukushima impact zones and (ii) those evaluated for research or practical issues. Regarding (i), only the area located within 20 m of the forest edges (bordering residential areas, roads and other living areas) were treated. In this buffer zone, the veg-

etation and contaminated organic layer (litter and humus) is gathered and transported out of forests. Among the potential methods investigated although not implemented widely (ii), the removal of the forest floor litter layer had soon been considered as a potential method for reduction in tree contamination in experimental studies. Removal of the forest floor was likely to be more useful when operated after the peak of the transfer of radiocesium from the aboveground parts of trees to the organic layer (Thiry et al., 2018). This peak typically occurs around 3-5 years after the initial deposition, although the time period varies with tree species and soil organic layer characteristics (IAEA-TECDOC-1927, 2020). Koarashi et al. (2020) tested the impact of litter removal conducted in a broadleaf forest in July 2014 (i.e. more than 3 years after the accident). They observed no effect on tree contamination and a decrease of litter ¹³⁷Cs contamination in the first year following remediation and suggested that this method should be applied even more rapidly (within 1– 2 years) after the accident, before the significant transfer of ¹³⁷Cs from litter to the underlying mineral soil. For coniferous stands, Thiry et al. (2018) indicated a low response of tree contamination to litter removal even in the long term because the initial ¹³⁷Cs foliar absorption is more influential than the root pathway for a long time.

In addition, clear-cutting (i.e. cutting all trees) and thinning (i.e. partial cutting) can be implemented; however, their additional contribution to decrease air dose rates could not be demonstrated. Potassium fertilisation can therefore be used to limit the absorption of radiocesium by plants, as demonstrated for konara oaks (Kobayashi et al., 2019).

In parallel to these decontamination issues, it should be stressed that the absence of forest management in humanmade forests can lead to other problems, such as the spread of insects and diseases. Forest maintenance includes planting, clearing, thinning and maintenance of forest roads, which are crucial to avoid a degradation of different forest functions (e.g. carbon sequestration, wood production, landslide control). Moreover, thinning and other particular silviculture treatments remain important for reducing fuel load and fire hazard, or just for implementing strategic fuel breaks – i.e. through converting one strip of land from one vegetation type to another for firefighting purposes, as experimented in Chernobyl forests (Ager et al., 2019). Still, the forest area which has been maintained in Fukushima Prefecture has decreased by ca. 50 % from 2011 onwards as a result of the access restrictions due to high dose rates (Hashimoto et al., 2022a). Restrictions have also been imposed on the shipping of wildlife meat (i.e. wild boar, Asian black bear, sika deer, spot-billed duck, green pheasant, copper pheasant) in Fukushima and/or nearby prefectures because of their excessive ¹³⁷Cs muscle contamination. These shipping restrictions along with a decrease of hunter numbers and of capture pressure (i.e. number of captures per hunter) observed all across Japan led to wildlife population expansion. Wild boar proliferation, in particular, leads to extensive damage to houses and crops in the main ¹³⁷Cs-fallout-impacted area (Hashimoto et al., 2022a). A recent study analysed ¹³⁷Cs concentrations in wild boar muscle samples (n = 221) collected from the DTRZ and surrounding areas between 2016 and 2020. This research outlined higher activity concentrations observed in the DTRZ compared to the surrounding areas, and an overall decrease of ¹³⁷Cs values with time (Saito et al., 2022). Seasonal variations in ¹³⁷Cs muscle concentrations were also observed, and these may be related to changing food habits and the fractions of available ¹³⁷Cs in the material ingested by wild boars (Saito et al., 2020). Nevertheless, these seasonal variations were shown to be less pronounced than in wild boar contaminated in Germany following the Chernobyl accident, and this observation may be due to their more diverse food sources in Japan (Berendes and Steinhauser, 2022). Overall, as the ¹³⁷Cs contamination in wildlife muscles decreases with the distance from FDNPP, the strategy may be two fold. First, in areas farther from FDNPP, where muscle contamination is likely to remain below the standard limit of $100 \,\mathrm{Bq}\,\mathrm{kg}^{-1}$ for meat consumption, shipping of the meat may be authorised after inspection of all slaughtered individuals conducted at special facilities specifically designed to this end in Tochigi and Ibaraki prefectures. Second, in the areas close to FDNPP, where this threshold is expected to be exceeded for a long time and where wildlife population is expanding, active extermination (by hunting or capture) and subsequent incineration of the bodies should be considered (Hashimoto et al., 2022a).

7 Export of radionuclides from forest to riverine ecosystems

Forests that remain contaminated with ¹³⁷Cs may supply contamination to lower landscape areas. A study showed that dissolved ¹³⁷Cs concentrations measured in a stream draining a forested headwater catchment was mainly derived from soil water with high dissolved ¹³⁷Cs concentrations originating from litter leachate. When storms occur, with the expansion of soil saturated zones, an increase in dissolved ¹³⁷Cs concentrations coinciding with the release of water stored in shallow soil layers is observed (Iwagami et al., 2019). This additional supply of dissolved ¹³⁷Cs from forest litter has been confirmed by leaching tests conducted on broadleaf litter in an area affected by saturation overland flow during storm events (Sakakibara et al., 2021).

Different pathways of radiocesium transfer from forests to river systems can be found, i.e. via litter fall into rivers, lateral inflow from the forest litter layer, and lateral transfer from the underlying forest soil. In a modelling exercise, Kurikami et al. (2019) showed that the decreasing trend of ¹³⁷Cs in river water and freshwater fish was due to a combination of the decreasing contamination trend in the forest leaves/needles and litter compartments, and the increasing contamination trend in soil.

When clear-cutting is conducted, suspended sediment exports were found to increase two fold, with a much more limited increase in ¹³⁷Cs export due to the very high sediment contribution of areas with low ¹³⁷Cs concentrations, e.g. channel bank erosion (Nishikiori et al., 2019).

Another approach relied on the use of a mass balance model to map the spatial distribution of ¹³⁷Cs inventories and quantify ¹³⁷Cs transport via sediment and litter in 2016–2017 along a deciduous forested hillslope of Date, in Fukushima Prefecture (Oda et al., 2022). They showed that ¹³⁷Cs inventories were significantly higher in downslope riparian areas (455 kBq m⁻²) than in the upslope ridge area (179 kBq m⁻²). Annual ¹³⁷Cs transport with litter and sediment corresponded to less than 0.5 % of the ¹³⁷Cs hillslope inventory, and transport of litter with high ¹³⁷Cs activity concentrations was found to provide the main pathway of ¹³⁷Cs transfer at that scale.

Nevertheless, this transfer of ¹³⁷Cs in forest environments, although significant in terms of export of contaminated material, was not shown to have an impact on radiation dose rates in forests, as shown by the monitoring of radiation levels along a hiking trail across forests in Tomioka Town in 2019, which remained stable despite the occurrence of the Hagibis super typhoon in October 2019 (Taira et al., 2020).

8 Impacts of decontamination in radionuclide activities in riverine systems

Multiple recent publications have confirmed that 137 Cs concentrations in river water and in sediment transported in rivers draining the main radioactive pollution plume strongly decreased between 2011 and 2020, and some of these datasets are available in open access (Taniguchi et al., 2020; Evrard et al., 2021). A database compiling 137 Cs activities measured in sediment (n=782) collected from 27 to 71 locations during 16 fieldwork campaigns conducted between November 2011 and November 2020 across catchments ($6450\,\mathrm{km}^2$) draining the main radioactive pollution plume of Fukushima Prefecture demonstrated that the radiocesium levels in sediment transiting these rivers decreased by more than 90 % between 2011 and 2020 (Evrard et al., 2021).

Interestingly, very similar results were obtained based on continuous and more detailed monitoring in local upper catchments of the region. Fluvial discharge of ¹³⁷Cs was monitored between 2011 and 2021 from two small rivers: Hiso River, draining mainly farmland (4 km²), and Wariki River, draining mainly forests (7 km²), in Iitate Village (Ueda et al., 2021). Both particulate and dissolved ¹³⁷Cs concentrations – particulate fluxes representing 90 % of the total ¹³⁷Cs export – were shown to have decreased very strongly, by more than 90 % over a 10-year period (with higher decreases observed in the catchment dominated by farmland than in that dominated by forests).

In the main river of the region (i.e. Abukuma River, draining ca. 5300 km² of land, characterised by heterogeneous initial ¹³⁷Cs deposition levels), Taniguchi et al. (2019) found that the high ¹³⁷Cs concentrations observed in suspended sediment just after the accident in 2011 showed a steep exponential decline that lasted for about 1 year and that was dominated by the supply of ¹³⁷Cs from paddy fields, other farmland and urban areas. This initial phase was followed by a more gradual secondary decline, with a higher contribution of ¹³⁷Cs from forests. Overall, the particulate form of ¹³⁷Cs represented 96.5 % of the exports investigated in this study between June 2011 and August 2015.

Decontamination works conducted in farmland and residential areas took place from 2013 to 2018 in the Special Decontamination Zone, including in those areas located near Niida River, flowing across Iitate Village and Minamisoma Town. A study combining river monitoring with governmental decontamination data and high-resolution satellite images provided a comprehensive impact assessment of these remediation works. Feng et al. (2022) showed the occurrence of two phases, with a first stage of increase in erosion (+237%)during decontamination (2013-2016) - when soils were left bare to remove the topsoil surface layer concentrating ¹³⁷Cs - followed by a decrease during the subsequent revegetation stage (2016). Despite this higher sediment supply, they showed that the material delivered to river systems contained reduced ¹³⁷Cs levels compared to the pre-decontamination period and that this stage of higher sediment supply and transfer was only temporary due to the rapid vegetation recovery after the completion of remediation works.

The Hagibis super typhoon, which made landfall in Japan on 12 October 2019 (Irasawa et al., 2020), was the first extreme rainfall event that occurred in the region after the completion of decontamination in the Special Decontamination Zone early in 2019. Its impact on sediment sources and sediment ¹³⁷Cs contamination was investigated through the analvsis of flood sediment deposits collected in the Mano and Niida river catchments and through comparison of their geochemical and colour properties with those analysed in potential sources (e.g. cropland, forests, and subsurface material originating from landslides and channel bank erosion; Evrard et al., 2020). The results showed that cropland and forests provided the main supply of sediment and that these sources had reduced ¹³⁷Cs concentrations, which may be explained by the effective decontamination of cropland and the dominance of rill and gully erosion under forests - mobilising deeper soil layers depleted in ¹³⁷Cs – after such an intense event.

A potential concern was that sediment from forests with high ¹³⁷Cs concentrations (as these zones have not been remediated) may be transported by river systems and deposited in nearby remediated cropland due to river overflow during intense hydrological events, potentially leading to recontamination of these areas. To investigate this potential issue, sediment that had deposited after the flood generated by the

2019 Hagibis super typhoon was collected along two rivers in Iitate Village to determine total and exchangeable ¹³⁷Cs and acid-extractable potassium (K) contents (Asano et al., 2022). These parameters were compared to those measured in nearby decontaminated soils (where no flood sediment deposition had occurred). Although sediment deposited by the flood showed 4-times higher ¹³⁷Cs concentrations than decontaminated soils, it showed 3-times lower ¹³⁷Cs exchangeable content. Furthermore, acid-extractable K, referred to as non-exchangeable K, was found to be sufficiently high to restrict ¹³⁷Cs transfer from soil to crops that may be planted in these fields afterwards.

Another issue may be related to the intermittent storage of ¹³⁷Cs contaminated sediment in the river floodplain, which may be remobilised in the future during extreme flooding events, although their residence times remain uncertain (Golosov et al., 2022). This will depend on the floodplain morphology, vegetation characteristics and on the planning of management operations (as river channels may be dredged and cleaned by the authorities). Overall, another study (2015-2019) conducted to determine changes in radioactive air dose rates in two riverside parks (along Mizunashi River) of Minamisoma City showed a general decrease in these rates. They attributed 35 % of the reduction to the physical decay of radiocesium, 14 % to the vertical migration of radiocesium into the soil and 51 % to the combined effect of typhoons and remediation works between 2015 and 2019. They additionally outlined the great attenuation of air dose rates due to the Hagibis super typhoon in 2019, which generated a significant flush of contaminated sediment stored in the plain towards the Pacific Ocean (Yamasaki et al., 2023).

As fishing was a major recreational activity in the region (which is allowed after purchasing a fishing ticket from a cooperative), the emergency monitoring of wild and cultured freshwater products by Fukushima Prefecture was implemented as soon as on 30 March 2011, with the exception of the designated evacuation zone (now referred to as the Difficult-to-Return Zone), which had not been targeted by monitoring inspections because of the expected high ¹³⁷Cs activities in freshwater products (Wada et al., 2022). For cultured fish in ponds (mainly common carp, salmon and char), very few samples exceeded the Japanese regulatory limit of $100 \,\mathrm{Bg \, kg^{-1}}$ of $^{137}\mathrm{Cs}$ in 2011-2012, and these concentrations were found to be below the detection limits of 137 Cs ($\sim 7 \,\mathrm{Bq \, kg^{-1}}$) in all samples from 2015 onwards. This may be explained by the fact that radiocesium uptake from food was controlled (using non-contaminated pellets and setting up an intake screen preventing contaminated wild prey from entering from outside the ponds). In contrast, several freshwater fishes were contaminated (containing more than 500 Bq kg⁻¹ of radiocesium and up to $18700 \,\mathrm{Bg \, kg^{-1}}$ in 2011–2012); the $100 \,\mathrm{Bg \, kg^{-1}}$ regulatory limit was no longer exceeded in freshwater fish by 2020 onwards (with the exception of the Difficult-to-Return Zone as it was not covered by the monitoring inspections). This

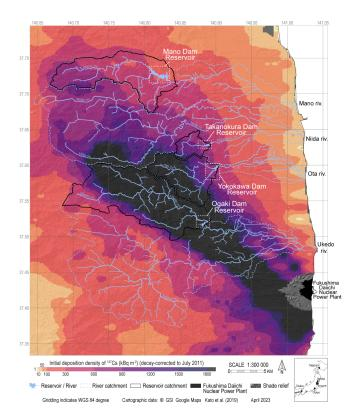


Figure 5. Main dam reservoirs in the radioactive pollution plume of Fukushima Prefecture.

justified the prohibition of shipment of eight species (ayu, common carp, crucian carp, Japanese dace, masu salmon, white-spotted charr, Japanese eel, Japanese mitten crab) from some areas of Fukushima and four neighbouring prefectures as of April 2021 and the ongoing prohibition of fishing in the Difficult-to-Return Zone (where salmon and char fishes showing contamination levels of up to 25 006 Bq kg⁻¹ were analysed in 2016; Wada et al., 2019). Although fishing has been allowed again in Abukuma River for most species as of April 2021, reputational damage remains problematic for the carp aquaculture industry in particular. For wild species, one of the main issues in the contamination of salmonids eating prey that consume litter and fungi from contaminated forests, thereby demonstrating radiocesium accumulation along the food web (Wada et al., 2019).

9 Remobilisation of radionuclides from reservoir and pond sediment

Dam reservoirs were shown to act as a sink for radionuclides, where they have been accumulating for more than 1 decade since the FDNPP accident (Sakai et al., 2021). In addition to the problems associated with the accumulation of contaminated sediment in these reservoirs, concerns were raised regarding the possible remobilisation of radionuclides from the sediment to the water column under anaerobic conditions.

Dissolved 137 Cs concentrations found in sediment-pore water from two highly contaminated reservoirs (i.e. Ogaki Dam and Yokokawa Dam) of the Fukushima-impacted area (3–66 Bq L $^{-1}$) were 1 to 2 orders of magnitude higher than in reservoir water, showing evidence of the remobilisation of bioavailable 137 Cs from sediment (Funaki et al., 2021). Furthermore, these authors identified a competitive ion exchange process between 137 Cs and NH $_4^+$ via a highly selective interaction with the frayed edge sites of phyllosilicate minerals, leading to very high variability of solid–liquid partition coefficient (K_d) values of sediment-pore water. The continuous supply of 137 Cs-contaminated sediment from the upper catchment prevailed over the diffusive flux of 137 Cs from sediment to overlying water.

Accordingly, reservoirs used for irrigation were shown to provide a perennial source of ¹³⁷Cs both in particle-bound and dissolved forms, in response to resuspension and desorption processes. Furthermore, a control was identified between reservoir outflow water temperature and dissolved ¹³⁷Cs activities in water. This further demonstrated that desorption of ¹³⁷Cs from sediment is due to the exchange with cations such as NH₄⁺ generated by biological activities. Furthermore, dissolved ¹³⁷Cs concentrations in outflow water exhibited seasonal variations, with an increasing trend in summer (Kubota et al., 2022).

Funaki et al. (2020) investigated ¹³⁷Cs concentrations in input and output water from Ogaki Dam Reservoir (2014–2019), and they demonstrated that dissolved ¹³⁷Cs concentrations were significantly higher in outflow than in inflow water. They also calculated the mass balance of ¹³⁷Cs in the reservoir and showed that dissolved ¹³⁷Cs outputs were significantly higher than the inputs, and they estimated that 32 %–40 % of the dissolved ¹³⁷Cs in the output water was produced in the reservoir. It therefore represents a source of bioavailable dissolved ¹³⁷Cs, with 0.04–0.09 % of the ¹³⁷Cs accumulated in the reservoir sediment being eluted to the overlaying water each year. Similar results have been obtained from another reservoir (i.e. Matsugabou Dam) of Fukushima Prefecture (Hayashi and Tsuji, 2020).

Furthermore, in the ponds of Okuma Town from 2015 to 2019 (Konoplev et al., 2021; Wakiyama et al., 2019), a decline in both particulate and dissolved $^{137}\mathrm{Cs}$ activity concentrations was revealed. The decline rate constants for the particulate $^{137}\mathrm{Cs}$ activity concentration were found to be higher than for the dissolved $^{137}\mathrm{Cs}$ activity concentration. In terms of seasonality, the dissolved $^{137}\mathrm{Cs}$ activity concentrations were higher from June to October, depending on the specific pond and year, most likely due to temperature dependence of $^{137}\mathrm{Cs}$ desorption from frayed edge sites of micaceous clay minerals. The apparent K_d ($^{137}\mathrm{Cs}$) in the suspended sediment water system was observed to have decreased over time. It was hypothesised that this trend was associated with the decomposition of glassy hot particles.

This outlines questions regarding the interest of removing contaminated sediment accumulated in reservoirs in order to limit ¹³⁷Cs desorption and allow the safe resumption of agricultural water use. Another problem is related to the contamination of fish living in these ponds, as ¹³⁷Cs levels analysed in fish collected in 2015-2016 in four ponds in the DTRZ near the FDNPP were found to be higher than in forest rivers of the zone, and they systematically exceeded the Japanese regulatory limit (100 Bq kg⁻¹) by 1 to 3 orders of magnitude (up to $15700 \,\mathrm{Bg \, kg^{-1}}$). This further demonstrates radiocesium bioaccumulation through the food web around bottom sediment in the ponds (Wada et al., 2019). This biomagnification process was observed in lakes and not in rivers (Ishii et al., 2020a). Even outside of the DTRZ and 5 years later, by 2020, despite remaining below the $100 \,\mathrm{Bq \, kg^{-1}}$ value, $^{137}\mathrm{Cs}$ continued to exceed the detection limits of ca. 7 Bq kg⁻¹ in 92.7% of fish samples collected from lakes and ponds of Fukushima Prefecture, where radiocesium has accumulated and may progressively elute from sediment (Wada et al., 2022). A peak in ¹³⁷Cs activities in lake fish was observed in summer, which may reflect the preferential remobilisation of ¹³⁷Cs from sediment during this season due to the higher concentrations of NH₄⁺ observed in bottom waters, although it may also be attributed to the higher feeding rates of fish observed during this part of the year (Matsuzaki et al., 2021).

10 Conclusions

Twelve years after the FDNPP accident, unprecedented soil decontamination works have been completed across a wide area in Japan and their effectiveness can be demonstrated through continuous research and monitoring efforts implemented by numerous Japanese research groups and their foreign counterparts. Nevertheless, it remains important to continue environmental monitoring activities initiated after the accident using optimised spatio-temporal approaches and novel indicators if necessary. Of note, data collection started earlier after the FDNPP accident compared to the situation in Chernobyl, and data were more comprehensive and shared in a more open way in Japan (Hashimoto et al., 2022d; Ishii et al., 2020b; Hashimoto et al., 2020b), although further improvements remain possible.

Based on this post-accidental experience, feedback can be provided to a wide range of communities to improve our preparedness in potentially affected regions (e.g. those located in the vicinity of nuclear power plants or those that may be affected by contaminant deposition following other industrial accidents) in the future (Hashimoto et al., 2022d). For instance, to be effective, the removal of the organic matter layer in deciduous forests should be conducted rapidly after the accident, which is now too late in the case of Fukushima. As the forest cover is too large to be fully decontaminated, in addition to the 20 m buffer zones along the forest edges, priority could be given to the decontamination of the so-called *satoyama* zones (Hashimoto et al., 2022d). In all cases, providing added value to the contaminated forest biomass

is a real issue and it still requires the further development and consolidation of various economic and technological approaches.

Runoff and river systems were shown to provide significant pathways of radiocesium redistribution. Accordingly, the expected increased frequency of typhoons may be of concern, as these events may lead to widespread flooding and significant forest disturbance (i.e. tree fall and associated landslides; Morimoto et al., 2021) and associated ¹³⁷Cs transfer. The potential impact of forest fires that may occur more frequently in the Fukushima region in response to increasing fuel load and global change should also be investigated as they may lead to the release of ¹³⁷Cs into the local atmosphere, as investigated in the region affected by Chernobyl (Evangeliou et al., 2014). Finally, the spatial pattern of deposition and subsequent redistribution of microparticles containing radiocesium that were found in different environmental compartments, including soils, and that may lead to specific health risks if they are inhaled should also be further investigated (Fueda et al., 2023).

Data availability. All the data provided in this review article can be accessed directly in the referenced publications or URL. Spatial layers displayed in the figures of this article are freely available on Zenodo (Evrard et al., 2023).

Author contributions. OE took the initiative and the lead to write this review article. TCC drew the maps and improved earlier map versions prepared by OE. TCC, PAC, YW and YT revised and contributed to the text.

Competing interests. At least one of the (co-)authors is a member of the editorial board of *SOIL*. The peer-review process was guided by an independent editor, and the authors also have no other competing interests to declare.

Disclaimer. Publisher's note: Copernicus Publications remains neutral with regard to jurisdictional claims in published maps and institutional affiliations.

Acknowledgements. The support of CNRS (Centre National de la Recherche Scientifique, France), CEA (Commissariat à l'Energie Atomique et aux Energies Alternatives, France) and the Institute of Environmental Radioactivity (IER) of Fukushima University in the framework of the MITATE Lab International Research Project (IRP) is gratefully acknowledged.

Financial support. This research benefitted from the support of the AMORAD (grant no. ANR-11-RSNR-0002) project (ANR, Agence Nationale de la Recherche, Programme des Investissements d'Avenir). This work was also supported by ERAN (Environmen-

tal Radioactivity Research Network Center), grant nos. I-21-22 and I-22-24. Thomas Chalaux-Clergue obtained a PhD fellowship from CEA, France, and a JSPS grant, which supported spending of the second PhD year at Kyoto Prefectural University (October 2022–September 2023). This work was also supported by Grants-in-Aid for JSPS Fellows (Pierre-Alexis Chaboche, grant no. 22F22712; Thomas Chalaux-Clergue, grant no. PE22708).

Review statement. This paper was edited by Rafael Clemente and reviewed by two anonymous referees.

References

- Ager, A. A., Lasko, R., Myroniuk, V., Zibtsev, S., Day, M. A., Usenia, U., Bogomolov, V., Kovalets, I., and Evers, C. R.: The wildfire problem in areas contaminated by the Chernobyl disaster, Sci. Total Environ., 696, 133954, https://doi.org/10.1016/j.scitotenv.2019.133954, 2019.
- Asano, I., Harada, N., Nakao, A., Evrard, O., and Yanai, J.: Impact of radiocesium contamination in flood sediment deposited after the 2019 typhoon on decontaminated fields of Fukushima Prefecture, Japan, Comp. Rendus. Géosci., 354, 131– 140, https://doi.org/10.5802/crgeos.122, 2022.
- Asanuma-Brice, C., Evrard, O., and Chalaux, T.: Why did so few refugees return to the Fukushima fallout-impacted region after remediation? An interdisciplinary case study from litate village, Japan, Int. J. Disast. Risk Re., 85, 103498, https://doi.org/10.1016/j.ijdrr.2022.103498, 2023.
- Berendes, O. and Steinhauser, G.: Exemplifying the "wild boar paradox": dynamics of cesium-137 contaminations in wild boars in Germany and Japan, J. Radioanal. Nucl. Ch., 331, 5003–5012, https://doi.org/10.1007/s10967-022-08528-2, 2022.
- Board of Audit of Japan: Status of Implementation of Projects Related to Recovery from the Great East Japan Earthquake, https://www.jbaudit.go.jp/pr/kensa/result/5/pdf/050203_01_zenbun.pdf, (last access: 27 March 2023), 2023 (in Japanese).
- Buesseler, K., Dai, M., Aoyama, M., Benitez-Nelson, C., Charmasson, S., Higley, K., Maderich, V., Masque, P., Morris, P. J., Oughton, D., and Smith, J. N.: Fukushima Daiichi-Derived Radionuclides in the Ocean: Transport, Fate, and Impacts, Ann. Rev. Mar. Sci., 9, 173–203, https://doi.org/10.1146/annurev-marine-010816-060733, 2017.
- Cabinet Order: Act on Special Measures for the Reconstruction and Revitalization of Fukushima, https://www.japaneselawtranslation.go.jp/en/laws/view/2582, (last access: 27 March 2023), 2012.
- Cremers, A., Elsen, A., Preter, P. D., and Maes, A.: Quantitative analysis of radiocaesium retention in soils, Nature, 335, 247–249, 1988.
- Cui, L., Orita, M., Taira, Y., and Takamura, N.: Radiocesium concentrations in mushrooms collected in Kawauchi Village five to eight years after the Fukushima Daiichi Nuclear Power Plant accident, PloS One, 15, e0239296, https://doi.org/10.1371/journal.pone.0239296, 2020.
- Diacre, A., Chalaux Clergue, T., Burban, S., Gauthier, C., Hubert, A., Humbert, A. C., Lefevre, I., Faure, A. L., Pointurier, F., and Evrard, O.: Temporal evolution of plu-

- tonium concentrations and isotopic ratios in the Ukedo Takase Rivers draining the Difficult-To-Return zone in Fukushima, Japan (2013–2020), Environ. Pollut., 319, 120963, https://doi.org/10.1016/j.envpol.2022.120963, 2023.
- Dubourg, M.: Chernobyl-A solution for the clean up of highly contaminated forests and woodlands, Radioprotection, 31, 487–499, 1996.
- Evangeliou, N., Balkanski, Y., Cozic, A., Hao, W. M., and Moller, A. P.: Wildfires in Chernobyl-contaminated forests and risks to the population and the environment: A new nuclear disaster about to happen?, Environ. Int. C, 73, 346–358, https://doi.org/10.1016/j.envint.2014.08.012, 2014.
- Evrard, O., Laceby, J. P., Lepage, H., Onda, Y., Cerdan, O., and Ayrault, S.: Radiocesium transfer from hillslopes to the Pacific Ocean after the Fukushima Nuclear Power Plant accident: A review, J. Environ. Radioactiv., 148, 92–110, https://doi.org/10.1016/j.jenvrad.2015.06.018, 2015.
- Evrard, O., Laceby, J. P., and Nakao, A.: Effectiveness of land-scape decontamination following the Fukushima nuclear accident: a review, SOIL, 5, 333–350, https://doi.org/10.5194/soil-5-333-2019, 2019.
- Evrard, O., Durand, R., Nakao, A., Patrick Laceby, J., Lefèvre, I., Wakiyama, Y., Hayashi, S., Asanuma-Brice, C., and Cerdan, O.: Impact of the 2019 typhoons on sediment source contributions and radiocesium concentrations in rivers draining the Fukushima radioactive plume, Japan, C. R. Géosci., 352, 199–211, https://doi.org/10.5802/crgeos.42, 2020.
- Evrard, O., Chartin, C., Laceby, J. P., Onda, Y., Wakiyama, Y., Nakao, A., Cerdan, O., Lepage, H., Jaegler, H., Vandromme, R., Lefèvre, I., and Bonté, P.: Radionuclide contamination in flood sediment deposits in the coastal rivers draining the main radioactive pollution plume of Fukushima Prefecture, Japan (2011–2020), Earth Syst. Sci. Data, 13, 2555–2560, https://doi.org/10.5194/essd-13-2555-2021, 2021.
- Evrard, O., Chalaux Clergue, T., Chaboche, P.-A., Wakiyama, Y., and Thiry, Y.: Spatial datasets associated with decontamination and remediation operations following the Fukushima nuclear accident, Japan (2011–2023), Zenodo [data set], https://doi.org/10.5281/zenodo.7827616, 2023.
- Feng, B., Onda, Y., Wakiyama, Y., Taniguchi, K., Hashimoto, A., and Zhang, Y.: Persistent impact of Fukushima decontamination on soil erosion and suspended sediment, Nat. Sustain., 5, 879–889, https://doi.org/10.1038/s41893-022-00924-6, 2022.
- Fesenko, S. V., Sanzharova, N. I., Isamov, N. N., and Shubina, O. A.: The Chernobyl Nuclear Power Plant Accident: Countermeasures and Remedial Actions in Agriculture, Biol. Bull., 48, 2127–2140, https://doi.org/10.1134/s1062359021120049, 2022.
- Fueda, K., Komiya, T., Minomo, K., Horie, K., Takehara, M., Yamasaki, S., Shiotsu, H., Ohnuki, T., Grambow, B., Law, G. W., Ewing, R., and Utsunomiya, S.: Occurrence of radioactive cesium-rich micro-particles (CsMPs) in a school building located 2.8 km south-west of the Fukushima Daiichi Nuclear Power Plant, Chemosphere, 138566, https://doi.org/10.1016/j.chemosphere.2023.138566, 2023.
- Funaki, H., Sakuma, K., Nakanishi, T., Yoshimura, K., and Katengeza, E. W.: Reservoir sediments as a long-term source of dissolved radiocaesium in water system; a mass balance case study of an artificial reservoir

- in Fukushima, Japan, Sci. Total Environ., 743, 140668, https://doi.org/10.1016/j.scitotenv.2020.140668, 2020.
- Funaki, H., Tsuji, H., Nakanishi, T., Yoshimura, K., Sakuma, K., and Hayashi, S.: Remobilisation of radiocaesium from bottom sediments to water column in reservoirs in Fukushima, Japan, Sci. Total Environ., 812, 152534, https://doi.org/10.1016/j.scitotenv.2021.152534, 2021.
- Golosov, V., Konoplev, A., Wakiyama, Y., Ivanov, M., and Komissarov, M.: Erosion and Redeposition of Sediments and Sediment-Associated Radiocesium on River Floodplains (the Niida River Basin and the Abukuma River as an Example), in: Behavior of Radionuclides in the Environment III, Springer, 97–133, ISBN: 978-981-16-6798-5, 2022.
- Gonze, M. A., Calmon, P., Hurtevent, P., and Coppin, F.: Meta-analysis of radiocesium contamination data in Japanese cedar and cypress forests over the period 2011–2017, Sci. Total Environ., 750, 142311, https://doi.org/10.1016/j.scitotenv.2020.142311, 2021.
- Goor, F. and Thiry, Y.: Processes, dynamics and modelling of radiocaesium cycling in a chronosequence of Chernobyl-contaminated Scots pine (*Pinus sylvestris L.*) plantations, Sci. Total Environ., 325, 163–180, https://doi.org/10.1016/j.scitotenv.2003.10.037, 2004.
- Hagiwara, H., Funaki, H., Shiribiki, N., Kanno, M., and Sanada, Y.: Characterization of radiocesium-bearing microparticles with different morphologies in soil around the Fukushima Daiichi nuclear power plant, J. Radioanal. Nucl. Ch., 331, 415–426, https://doi.org/10.1007/s10967-021-08061-8, 2021.
- Hashimoto, S., Imamura, N., Kaneko, S., Komatsu, M., Matsuura, T., Nishina, K., and Ohashi, S.: New predictions of ^{137C}s dynamics in forests after the Fukushima nuclear accident, Sci. Rep., 10, 29 pp., https://doi.org/10.1038/s41598-019-56800-5, 2020a.
- Hashimoto, S., Imamura, N., Kawanishi, A., Komatsu, M., Ohashi, S., Nishina, K., Kaneko, S., Shaw, G., and Thiry, Y.: A dataset of ¹³⁷Cs activity concentration and inventory in forests contaminated by the Fukushima accident, Sci. Data, 7, 431 pp., https://doi.org/10.1038/s41597-020-00770-1, 2020b.
- Hashimoto, S., Komatsu, M., Imamura, N., and Ohashi, S.: Forest Ecosystems Chapter 5, International Atomic Energy Agency (IAEA)1011-4289 978-92-0-117920-3, 129–178, IAEA-TECDOC-1927, https://www-pub.iaea.org/MTCD/Publications/PDF/TE-1927web.pdf (last access: 4 September 2023), 2020c.
- Hashimoto, S., Komatsu, M., and Miura, S.: Impacts of Radioactive Contamination of Forest on Life, in: Forest Radioecology in Fukushima, Springer, 75–126, ISBN: 978-981-16-9404-2, 2022a.
- Hashimoto, S., Komatsu, M., and Miura, S.: Behavior of Radiocesium in the Forest, in: Forest Radioecology in Fukushima, Springer, 21–46, ISBN: 978-981-16-9404-2, 2022b.
- Hashimoto, S., Komatsu, M., and Miura, S.: The Future of Forests in Fukushima: How Should We Face Radioactive Contamination of Forests, in: Forest Radioecology in Fukushima, Springer, 127–139, ISBN: 978-981-16-9404-2, 2022d.
- Hayashi, S. and Tsuji, H.: Role and effect of a dam on migration of radioactive cesium in a river catchment after the Fukushima Daiichi Nuclear Power Plant accident, Global Environ. Res., 24, 105–113, 2020.

- Hori, M., Saito, T., and Shozugawa, K.: Source evaluation of ¹³⁷Cs in foodstuffs based on trace ¹³⁴Cs radioactivity measurements following the Fukushima nuclear accident, Sci. Rep., 8, 16806, https://doi.org/10.1038/s41598-018-35183-z, 2018.
- IAEA-TECDOC-1927: Environmental Transfer of Radionuclides in Japan following the Accident at the Fukushima Daiichi Nuclear Power Plant, International Atomic Energy Agency, Vienna, https://www-pub.iaea.org/MTCD/Publications/ PDF/TE-1927web.pdf (last access: 4 September 2023), 2020.
- ICRP: Radiological protection of people and the environment in the event of a large nuclear accident: update of ICRP Publications 109 and 111, ICRP Publication 146, Ann. ICRP, 49, 11–135, 2020.
- Imamura, N., Komatsu, M., Hashimoto, S., Fujii, K., Kato, H., Thiry, Y., and Shaw, G.: Vertical distributions of radiocesium in Japanese forest soils following the Fukushima Daiichi Nuclear Power Plant accident: A meta-analysis, J. Environ. Radioactiv., 225, 106422, https://doi.org/10.1016/j.jenvrad.2020.106422, 2020.
- Inoue, Y., Saito, T., Iwasaki, A., Nemoto, T., and Ono, T.: Hyperspectral assessment of soil fertility in farm fields in Fukushima decontaminated after the radioactive fallout, Soil Sci. Plant Nutr., 66, 820–827, https://doi.org/10.1080/00380768.2020.1753237, 2020.
- Irasawa, M., Koi, T., Tsou, C.-Y., Kato, N., Matsuo, S., Arai, M.,
 Kaibori, M., Yamada, T., Kasai, M., and Wakahara, T.: October
 2019 Sediment Disaster in the Tohoku Region owing to Typhoon
 No. 19 (Typhoon Hagibis), Int. J. Eros. Cont. Eng., 13, 48–55,
 2020.
- Ishii, Y., Matsuzaki, S. S., and Hayashi, S.: Different factors determine ¹³⁷Cs concentration factors of freshwater fish and aquatic organisms in lake and river ecosystems, J. Environ. Radioactiv., 213, 106102, https://doi.org/10.1016/j.jenvrad.2019.106102, 2020a
- Ishii, Y., Matsuzaki, S. S., and Hayashi, S.: Data on ¹³⁷Cs concentration factor of freshwater fish and aquatic organisms in lake and river ecosystems, Data Brief, 28, 105043, https://doi.org/10.1016/j.dib.2019.105043, 2020b.
- Iwagami, S., Tsujimura, M., Onda, Y., Konuma, R., Satou, Y., Sakakibara, K., and Yoschenko, V.: Dissolved ¹³⁷Cs concentrations in stream water and subsurface water in a forested headwater catchment after the Fukushima Dai-ichi Nuclear Power Plant accident, J. Hydrol., 573, 688–696, https://doi.org/10.1016/j.jhydrol.2019.04.019, 2019.
- Japanese Architecture and Art Net Users Systems: Itabuki 板葺~, https://www.aisf.or.jp/~jaanus/deta/i/itabuki.htm, (last access: 13 April 2023), 2001.
- Japanese Ministry of Agriculture, F. A. F.: Cause of High Radioactive Caesium Concentration in Rice and Remediation Measures Summary Report on the Results of Cause Analysis and Test Rice Planting, Fukushima Prefecture, http://www.pref.fukushima.lg.jp/download/1/youinkaiseki-kome130124.pdf, (last access: 13 April 2023), 2013 (in Japanese).
- Japanese Ministry of Environment: Decontamination Guidelines, 2nd Ed., Tentative Translation, http://josen.env.go.jp/en/, (last access: 13 April 2023), 2013.
- Japanese Ministry of the Environment: Information on decontamination Fukushima revitalisation in data, http://josen.env.go.

- jp/plaza/info/data/pdf/data_2303_01.pdf, (last access: 27 March 2023), 2023a.
- Japanese Ministry of the Environment: Reprun Fukushima, http://shiteihaiki.env.go.jp/tokuteihaiki_umetate_fukushima/ reprun/en/, (last access: 27 March 2023), 2023b.
- Kanasashi, T., Miura, S., Hirai, K., Nagakura, J., and Ito, H.: Relationship between the activity concentration of (137)Cs in the growing shoots of Quercus serrata and soil (137)Cs, exchangeable cations, and pH in Fukushima, Japan, J. Environ. Radioactiv., 220/221, 106276, https://doi.org/10.1016/j.jenvrad.2020.106276, 2020.
- Kato, H., Onda, Y., Gao, X., Sanada, Y., and Saito, K.: Reconstruction of a Fukushima accident-derived radiocesium fallout map for environmental transfer studies, J. Environ. Radioactiv., 210, 105996, https://doi.org/10.1016/j.jenvrad.2019.105996, 2019a.
- Kato, H., Onda, Y., Saidin, Z. H., Sakashita, W., Hisadome, K., and Loffredo, N.: Six-year monitoring study of radiocesium transfer in forest environments following the Fukushima nuclear power plant accident, J. Environ. Radioactiv., 210, 105817, https://doi.org/10.1016/j.jenvrad.2018.09.015, 2019b.
- Keesstra, S. D., Bouma, J., Wallinga, J., Tittonell, P., Smith, P., Cerdà, A., Montanarella, L., Quinton, J. N., Pachepsky, Y., van der Putten, W. H., Bardgett, R. D., Moolenaar, S., Mol, G., Jansen, B., and Fresco, L. O.: The significance of soils and soil science towards realization of the United Nations Sustainable Development Goals, Soil, 2, 111–128, https://doi.org/10.5194/soil-2-111-2016, 2016.
- Kimura, K.: Impact of the Nuclear Accident on the Production and Distribution of Special Forest Products, and Future Research Tasks, J. Jpn. For. Soc., 103, 13–21, 2021 (in Japanese).
- Kimura, K.: Current Situation of Forest Use in Fukushima 10 Years after the Nuclear Power Plant Accident, J. Jpn. For. Soc., 105, 96–102, 2023.
- Koarashi, J., Atarashi-Andoh, M., Nishimura, S., and Muto, K.: Effectiveness of decontamination by litter removal in Japanese forest ecosystems affected by the Fukushima nuclear accident, Sci. Rep., 10, 6614, https://doi.org/10.1038/s41598-020-63520-8-2020
- Kobayashi, M., Takeno, K., Matsumoto, K., Matsunami, H., Tsuruta, S.-i., and Ando, S.: Cesium transfer to Gramineae biofuel crops grown in a field polluted by radioactive fallout and efficiency of trapping the cesium stable isotope in a small-scale model system for biomass gasification, Grassland Sci., 59, 173–181, https://doi.org/10.1111/grs.12024, 2013.
- Kobayashi, R., Kobayashi, N. I., Tanoi, K., Masumori, M., and Tange, T.: Potassium supply reduces cesium uptake in Konara oak not by an alteration of uptake mechanism, but by the uptake competition between the ions, J. Environ. Radioactiv., 208/209, 106032, https://doi.org/10.1016/j.jenvrad.2019.106032, 2019.
- Kobayashi, T., Kuramochi, H., Xu, K. Q., and Aizawa, T.: Bioleaching and removal of radiocesium in anaerobic digestion of biomass crops: Effect of crop type on partitioning of cesium, Biotechnol. Rep., 28, e00561, https://doi.org/10.1016/j.btre.2020.e00561, 2020.
- Komatsu, M., Nishina, K., and Hashimoto, S.: Extensive analysis of radiocesium concentrations in wild mushrooms in eastern Japan affected by the Fukushima nuclear accident: Use of open accessible monitoring data, Environ. Pollut., 255, 113236, https://doi.org/10.1016/j.envpol.2019.113236, 2019.

- Konoplev, A., Wakiyama, Y., Wada, T., Udy, C., Kanivets, V., Ivanov, M. M., Komissarov, M., Takase, T., Goto, A., and Nanba, K.: Radiocesium distribution and mid-term dynamics in the ponds of the Fukushima Dai-ichi nuclear power plant exclusion zone in 2015–2019, Chemosphere, 265, 129058, https://doi.org/10.1016/j.chemosphere.2020.129058, 2021.
- Kubota, T., Shin, M., Mampuku, Y., Hamamatsu, S., and Hachinohe, M.: Dynamics of radiocesium in an irrigation reservoir managed at low water level from the perspective of inflow and outflow water quality under non-flood conditions, Paddy Water Environ., 20, 369–379, https://doi.org/10.1007/s10333-022-00898-3, 2022.
- Kurikami, H., Sakuma, K., Malins, A., Sasaki, Y., and Niizato, T.: Numerical study of transport pathways of ¹³⁷Cs from forests to freshwater fish living in mountain streams in Fukushima, Japan, J. Environ. Radioactiv., 208, 106005, https://doi.org/10.1016/j.jenvrad.2019.106005, 2019.
- Kuroda, Y., Goto, A., Terauchi, H., and Suzuki, S.: Change in sense of food safety associated with social connectedness and information sources-A 10-year longitudinal survey before and after the Fukushima nuclear power plant accident, Public Health, 194, 156–162, https://doi.org/10.1016/j.puhe.2021.03.004, 2021.
- Kurokawa, K., Nakao, A., Wakabayashi, S., Fujimura, S., Eguchi, T., Matsunami, H., and Yanai, J.: Advanced approach for screening soil with a low radiocesium transfer to brown rice in Fukushima based on exchangeable and nonexchangeable potassium, Sci. Total Environ., 743, 140458, https://doi.org/10.1016/j.scitotenv.2020.140458, 2020.
- Li, P., Gong, Y., and Komatsuzaki, M.: Temporal dynamics of ¹³⁷Cs distribution in soil and soil-to-crop transfer factor under different tillage systems after the Fukushima Daiichi Nuclear Power Plant accident in Japan, Sci. Total Environ., 697, 134060, https://doi.org/10.1016/j.scitotenv.2019.134060, 2019.
- Lyons, P. C., Okuda, K., Hamilton, M. T., Hinton, T. G., and Beasley, J. C.: Rewilding of Fukushima's human evacuation zone, Front. Ecol. Environ., 18, 127–134, https://doi.org/10.1002/fee.2149, 2020.
- Mabon, L.: Enhancing post-disaster resilience by "building back greener": Evaluating the contribution of nature-based solutions to recovery planning in Futaba County, Fukushima Prefecture, Japan, Landscape Urban Plan., 187, 105–118, https://doi.org/10.1016/j.landurbplan.2019.03.013, 2019.
- Mabon, L. and Kawabe, M.: Bring voices from the coast into the Fukushima treated water debate, P. Natl. Acad. Sci. USA, 119, e2205431119, https://doi.org/10.1073/pnas.2205431119, 2022.
- Manaka, T., Imamura, N., Kaneko, S., Miura, S., Furusawa, H., and Kanasashi, T.: Six-year trends in exchangeable radiocesium in Fukushima forest soils, J. Environ. Radioactiv., 203, 84–92, https://doi.org/10.1016/j.jenvrad.2019.02.014, 2019.
- Matsuzaki, S. S., Tanaka, A., Kohzu, A., Suzuki, K., Komatsu, K., Shinohara, R., Nakagawa, M., Nohara, S., Ueno, R., Satake, K., and Hayashi, S.: Seasonal dynamics of the activities of dissolved ¹³⁷Cs and the ¹³⁷Cs of fish in a shallow, hypereutrophic lake: Links to bottom-water oxygen concentrations, Sci. Total Environ., 761, 143257, https://doi.org/10.1016/j.scitotenv.2020.143257, 2021.
- Miura, H., Kurihara, Y., Sakaguchi, A., Tanaka, K., Yamaguchi, N., Higaki, S., and Takahashi, Y.: Discovery of radiocesium-bearing microparticles in river water and their influence on

- the solid-water distribution coefficient (Kd) of radiocesium in the Kuchibuto River in Fukushima, Geochem. J., 52, https://doi.org/10.2343/geochemj.2.0517, 2018.
- Morimoto, J., Aiba, M., Furukawa, F., Mishima, Y., Yoshimura, N., Nayak, S., Takemi, T., Chihiro, H., Matsui, T., and Nakamura, F.: Risk assessment of forest disturbance by typhoons with heavy precipitation in northern Japan, Forest Ecol. Manag., 479, 118521, https://doi.org/10.1016/j.foreco.2020.118521, 2021.
- Morino, Y., Ohara, T., Watanabe, M., Hayashi, S., and Nishizawa, M.: Episode analysis of deposition of radiocesium from the Fukushima Daiichi nuclear power plant accident, Environ. Sci. Technol., 47, 2314–2322, https://doi.org/10.1021/es304620x, 2013
- Nagao, S.: Impacts of Fukushima Nuclear Accident on Freshwater Environments, Springer, https://doi.org/10.1007/978-981-16-3671-4, 2021.
- Nakajima, T., Ohara, T., Uematsu, M., and Onda, Y.: Environmental contamination from the Fukushima nuclear disaster: dispersion, monitoring, mitigation and lessons learned, Cambridge University Press, https://doi.org/10.1017/9781108574273, 2019.
- Nakamura, K., Chiba, S., Kiuchi, T., Nabeshi, H., Tsutsumi, T., Akiyama, H., and Hachisuka, A.: Comprehensive analysis of a decade of cumulative radiocesium testing data for foodstuffs throughout Japan after the 2011 Fukushima Daiichi Nuclear Power Plant accident, PloS One, 17, e0274070, https://doi.org/10.1371/journal.pone.0274070, 2022.
- Nakanishi, T. M. and Tanoi, K.: Agricultural implications of the Fukushima nuclear accident: the first three years, Springer Nature, https://doi.org/10.1007/978-4-431-54328-2, 2016.
- Nakanishi, T. M.: Agricultural aspects of radiocontamination induced by the Fukushima nuclear accident A survey of studies by the Univ. of Tokyo Agricultural Dept(2011–2016), P. Jpn. Acad. B, 94, 20–34, 2018.
- Nanba, K., Konoplev, A., and Wada, T.: Behavior of Radionuclides in the Environment III Fukushima, Springer Singapore, https://doi.org/10.1007/978-981-16-6799-2, 2022.
- Neda, H.: Reducing radiocesium uptake by cultured mushrooms, Tokusan Jouhou, 35, 8–12, 2013.
- Nishikiori, T., Hayashi, S., Watanabe, M., and Yasutaka, T.: Impact of clearcutting on radiocesium export from a Japanese forested catchment following the Fukushima nuclear accident, PloS One, 14, e0212348, https://doi.org/10.1371/journal.pone.0212348, 2019.
- Nishikiori, T., Kubota, T., Miyazu, S., Harada, N., Yoshikawa, N., Fujiwara, H., and Saito, T.: Input and output pathways determining potassium budgets in two paddy fields subjected to countermeasures against radiocesium in Fukushima, Japan, PloS One, 15, e0232139, https://doi.org/10.1371/journal.pone.0232139, 2020.
- Oda, T., Hotta, N., Miura, S., Endo, I., Tanoi, K., Renschler, C. S., and Ohte, N.: Redistribution of the soil ¹³⁷Cs inventory through litter and sediment transport on a hillslope covered by deciduous forest in Fukushima, Japan, Earth Surf. Proc. Land., 47, 2531–2543, https://doi.org/10.1002/esp.5393, 2022.
- Ohashi, S., Kuroda, K., Fujiwara, T., and Takano, T.: Tracing radioactive cesium in stem wood of three Japanese conifer species 3 years after the Fukushima Dai-ichi Nuclear Power Plant accident, J. Wood Sci., 66, 1–12, 2020.

- Okumura, M., Kerisit, S., Bourg, I. C., Lammers, L. N., Ikeda, T., Sassi, M., Rosso, K. M., and Machida, M.: Radiocesium interaction with clay minerals: Theory and simulation advances Post-Fukushima, J. Environ. Radioactiv., 189, 135–145, https://doi.org/10.1016/j.jenvrad.2018.03.011, 2018.
- Okumura, T., Yamaguchi, N., Dohi, T., Iijima, K., and Kogure, T.: Dissolution behaviour of radiocaesium-bearing microparticles released from the Fukushima nuclear plant, Sci. Rep., 9, 3520, https://doi.org/10.1038/s41598-019-40423-x, 2019.
- Onda, Y., Taniguchi, K., Yoshimura, K., Kato, H., Takahashi, J., Wakiyama, Y., Coppin, F., and Smith, H.: Radionuclides from the Fukushima Daiichi Nuclear Power Plant in terrestrial systems, Nat. Rev. Earth Environ., 1, 644–660, https://doi.org/10.1038/s43017-020-0099-x, 2020.
- Ota, M. and Koarashi, J.: Contamination processes of tree components in Japanese forest ecosystems affected by the Fukushima Daiichi Nuclear Power Plant accident ¹³⁷Cs fallout, Sci. Total Environ., 816, 151587, https://doi.org/10.1016/j.scitotenv.2021.151587, 2022.
- Reconstruction Agency: Status of Reconstruction and Reconstruction Efforts as of February 2023, https://www.reconstruction.go.jp/english/topics/Progress_to_date/English_February_2023_genjoutorikumi.pdf, (last access: 27 March 2023, 2023.
- Saito, R., Nemoto, Y., and Tsukada, H.: Relationship between radiocaesium in muscle and physicochemical fractions of radiocaesium in the stomach of wild boar, Sci. Rep., 10, 6796, https://doi.org/10.1038/s41598-020-63507-5, 2020.
- Saito, R., Kumada, R., Inami, K., Kanda, K., Kabeya, M., Tamaoki, M., and Nemoto, Y.: Monitoring of radioactive cesium in wild boars captured inside the difficult-to-return zone in Fukushima Prefecture over a 5-year period, Sci. Rep., 12, 5667, https://doi.org/10.1038/s41598-022-08444-1, 2022.
- Sakai, M., Tsuji, H., Ishii, Y., Ozaki, H., Takechi, S., Jo, J., Tamaoki, M., Hayashi, S., and Gomi, T.: Untangling radiocesium dynamics of forest-stream ecosystems: A review of Fukushima studies in the decade after the accident, Environ. Pollut., 288, 117744, https://doi.org/10.1016/j.envpol.2021.117744, 2021.
- Sakakibara, K., Iwagami, S., Tsujimura, M., Konuma, R., Sato, Y., and Onda, Y.: Radiocesium leaching from litter during rainstorms in the Fukushima broadleaf forest, Sci. Total Environ., 796, 148929, https://doi.org/10.1016/j.scitotenv.2021.148929, 2021.
- Shaw, G., Robinson, C., Holm, E., Frissel, M., and Crick, M.: A cost-benefit analysis of long-term management options for forests following contamination with ¹³⁷Cs, J. Environ. Radioactiv., 56, 185–208, 2001.
- Shin, M., Kubota, T., Manpuku, Y., Suzuki, Y., Yasutaka, T., Matsunami, H., and Ota, T.: Behavior of radiocesium in decontaminated paddy fields in Fukushima Prefecture, Japan, Paddy Water Environ., 17, 703–714, https://doi.org/10.1007/s10333-019-00694-6, 2019.
- Tagami, K., Hashimoto, S., Kusakabe, M., Onda, Y., Howard, B., Fesenko, S., Prohl, G., Harbottle, A. R., and Ulanowski, A.: Pre- and post-accident environmental transfer of radionuclides in Japan: lessons learned in the IAEA MODARIA II programme, J. Radiol. Prot., 42, 020509, https://doi.org/10.1088/1361-6498/ac670c, 2022.

- Taira, Y., Matsuo, M., Yamaguchi, T., Yamada, Y., Orita, M., and Takamura, N.: Radiocesium levels in contaminated forests has remained stable, even after heavy rains due to typhoons and localized downpours, Sci. Rep., 10, 19215, https://doi.org/10.1038/s41598-020-75857-1, 2020.
- Taniguchi, K., Onda, Y., Smith, H. G., Blake, W., Yoshimura, K., Yamashiki, Y., Kuramoto, T., and Saito, K.: Transport and Redistribution of Radiocesium in Fukushima Fallout through Rivers, Environ. Sci. Technol., 53, 12339-12347, https://doi.org/10.1021/acs.est.9b02890, 2019.
- Taniguchi, K., Onda, Y., Smith, H. G., Blake, W., Yoshimura, K., Yamashiki, Y., and Kuramoto, T.: Dataset on the 6-year radiocesium transport in rivers near Fukushima Daiichi nuclear power plant, Sci. Data, 7, 433, https://doi.org/10.1038/s41597-020-00774-x, 2020.
- Thiry, Y., Kruyts, N., and Delvaux, B.: Respective horizon contributions to Cesium-137 soil-to-plant transfer: a pot experiment approach, Wiley Online Library0047-2425, 29, 1180–1185, 2000.
- Thiry, Y., Navez, F., and Vandenhove, H.: Fate of biomass-derived radiocaesium and radiostrontium in downdraft fixed-bed gasification process: a test rig approach, Proceedings of 1st World Conference on Biomass for Energy and Industry, London: James and James Science Publishers Ltd, 2001, 263–266, 9781902916156, 2001.
- Thiry, Y., Albrecht, A., and Tanaka, T.: Development and assessment of a simple ecological model (TRIPS) for forests contaminated by radiocesium fallout, J. Environ. Radioactiv., 190/191, 149–159, https://doi.org/10.1016/j.jenvrad.2018.05.009, 2018.
- Thiry, Y., Tanaka, T., Dvornik, A. A., and Dvornik, A. M.: TRIPS 2.0: Toward more comprehensive modeling of radiocaesium cycling in forest, J. Environ. Radioactiv., 214/215, 106171, https://doi.org/10.1016/j.jenvrad.2020.106171, 2020.
- Ueda, S., Hasegawa, H., Ohtsuka, Y., Ochiai, S., and Tani, T.: Ten-year radiocesium fluvial discharge patterns from watersheds contaminated by the Fukushima nuclear power plant accident, J. Environ. Radioactiv., 240, 106759, https://doi.org/10.1016/j.jenvrad.2021.106759, 2021.
- US FDA: FDA Response to the Fukushima Daiichi Nuclear Power Facility Incident, https://www.fda.gov/news-events/public-health-focus/fda-response-fukushima-daiichi-nuclear-power-facility-incident#new1, (last access: 4 July 2023), 2023.
- Vandenhove, H., Thiry, Y., Gommers, A., Goor, F., Jossart, J.-M., Holm, E., Gäufert, T., Roed, J., Grebenkov, A., and Timofeyev, S.: Short rotation coppice for revaluation of contaminated land, J. Environ. Radioactiv., 56, 157–184, 2001.
- Vandenhove, H. and Turcanu, C.: Agricultural land management options after the Chernobyl and Fukushima accidents: The articulation of science, technology, and society, Int. Environ. Assess. Manag., 12, 662–666, https://doi.org/10.1002/ieam.1826, 2016.
- Wada, T., Konoplev, A., Wakiyama, Y., Watanabe, K., Furuta, Y., Morishita, D., Kawata, G., and Nanba, K.: Strong contrast of cesium radioactivity between marine and freshwater fish in Fukushima, J. Environ. Radioactiv., 204, 132–142, https://doi.org/10.1016/j.jenvrad.2019.04.006, 2019.
- Wada, T., Nemoto, Y., Fujita, T., Kawata, G., Kamiyama, K., Sohtome, T., Narita, K., Watanabe, M., Shimamura, S., Enomoto, M., Suzuki, S., Amano, Y., Morishita, D., Matsumoto, A., Morioka, Y., Tomiya, A., Sato, T., Niizeki, K., Iwasaki, T., Sato,

- M., Mizuno, T., and Nanba, K.: Cesium Radioactivity in Marine and Freshwater Products and Its Relation to the Restoration of Fisheries in Fukushima: A Decade Review, in: Behavior of Radionuclides in the Environment III: Fukushima, edited by: Nanba, K., Konoplev, A., and Wada, T., Springer Singapore, Singapore, 313–351, 9789811667992, 2022.
- Wakiyama, Y., Konoplev, A., Wada, T., Takase, T., Igarashi, Y., Nanba, K., and Byrnes, I.: Temporal trends of 137Cs activity concentration in pond waters in the vicinity of Fukushima Dai-ichi nuclear power plant, Proc. IAHS, 381, 101–106, https://doi.org/10.5194/piahs-381-101-2019, 2019.
- Xixi, Z., Tongkun, Q., and Yecheng, W.: Optimal strategies for stakeholders of Fukushima nuclear waste water discharge in Japan, Mar. Pol., 135, 104881, https://doi.org/10.1016/j.marpol.2021.104881, 2022.
- Yamasaki, T., Suzuki, S., and Nishikiori, T.: Impact evaluation of typhoons and remediation works on spatiotemporal evolution of air dose rate in two riverside parks in Fukushima, Japan after the Dai-ichi nuclear power plant accident, J. Environ. Manag., 332, 117311, https://doi.org/10.1016/j.jenvman.2023.117311, 2023.
- Yasutaka, T. and Naito, W.: Assessing cost and effectiveness of radiation decontamination in Fukushima Prefecture, Japan, J. Environ. Radioactiv., 151, 512–520, https://doi.org/10.1016/j.jenvrad.2015.05.012, 2016.
- Yoschenko, V., Nanba, K., Wada, T., Johnson, T. E., Zhang, J., Workman, D., and Nagata, H.: Late phase radiocesium dynamics in Fukushima forests post deposition, J. Environ. Radioactiv., 251/252, 106947, https://doi.org/10.1016/j.jenvrad.2022.106947, 2022.
- Zhu, Y. G. and Smolders, E.: Plant uptake of radiocaesium: a review of mechanisms, regulation and application, J. Exp. Bot., 51, 1635–1645, 2000.